

### Southern Area Planning Committee

8th December 2021

#### 7b) PL/2021/08056 - Brackendale, Junction Road, Alderbury, SP5 3AZ

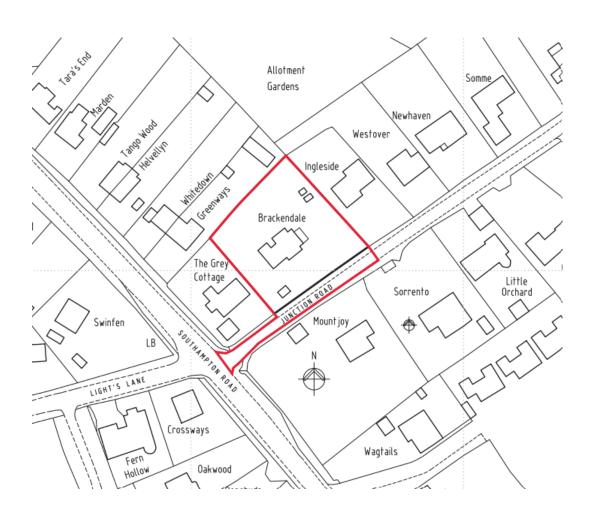
Demolition of the existing dwelling house 'Brackendale', and for the erection of 2 x detached dwellings, associated parking, access and hard and soft landscaping.

#### **Recommendation: Approve with conditions**



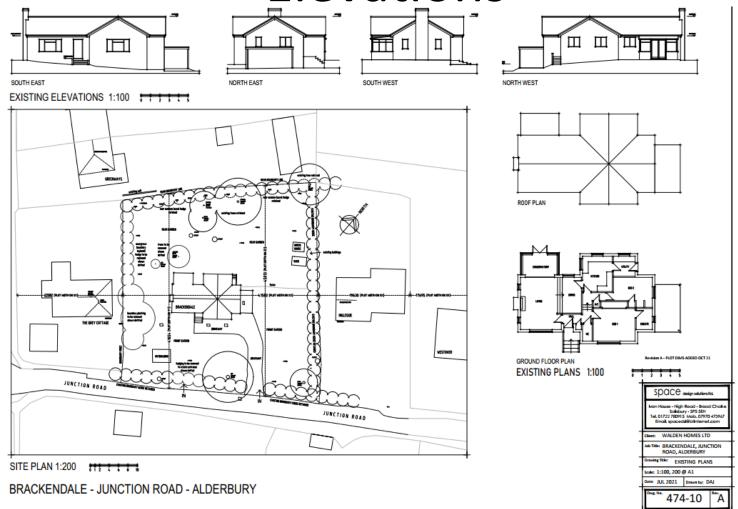


#### **Location Plan**



### Existing Site Plan Layout and

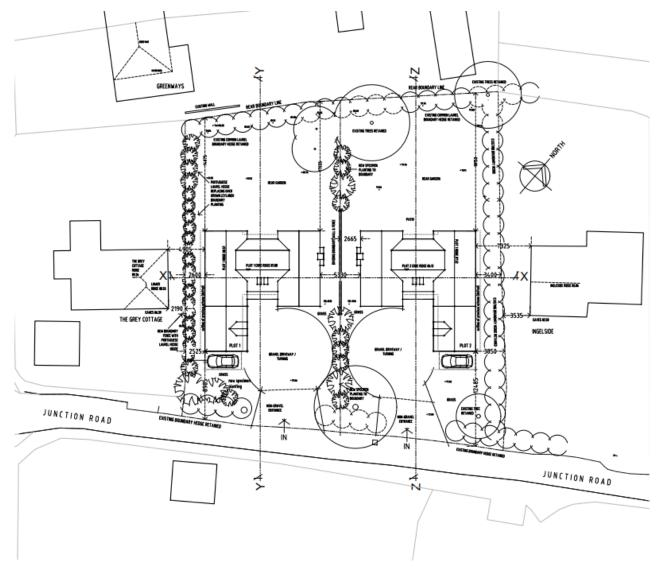
Elevations



Page 4

Δ

#### **Proposed Site Layout**

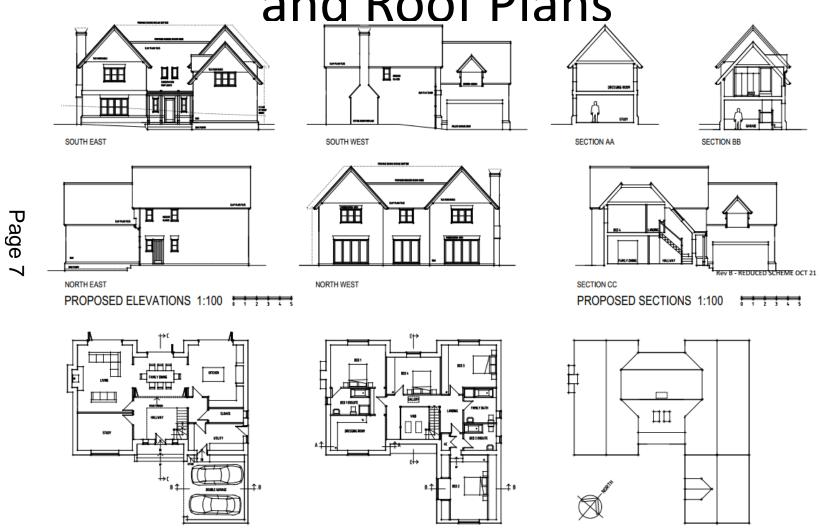


### Plot 1 Elevations, Sections, Floor and Roof Plans



### Plot 2 Elevations, Sections, Floor

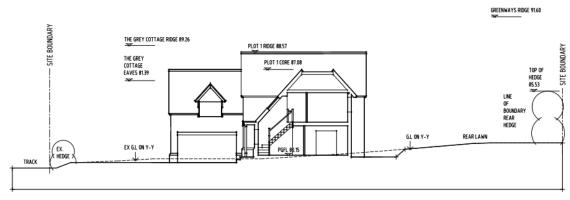
and Roof Plans



#### Proposed Street Scene and Section



PROPOSED SECTION XX



PROPOSED SECTION YY (through Plot 1)

#### Entrance to site



#### Views of Junction Road adjacent to Brackendale



#### Neighbouring dwellings known as The Grey Cottage and Ingleside



## Views of the north western (rear) and north eastern boundaries



#### Views of the south/south western boundary



# Views of the south eastern boundary and rear façade of dwelling



# Views from the south eastern boundary and of south western boundary



#### 7a) PL/2021/05622 - 97 East Gomeldon Road, Gomeldon, Salisbury, SP4 6LZ

Demolition of an agricultural barn, the erection of a bungalow and associated change of use of land.

**Recommendation: Refusal** 

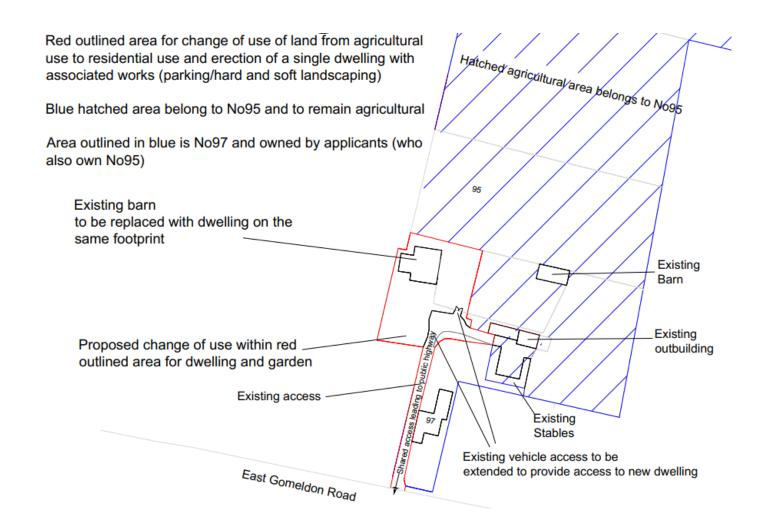




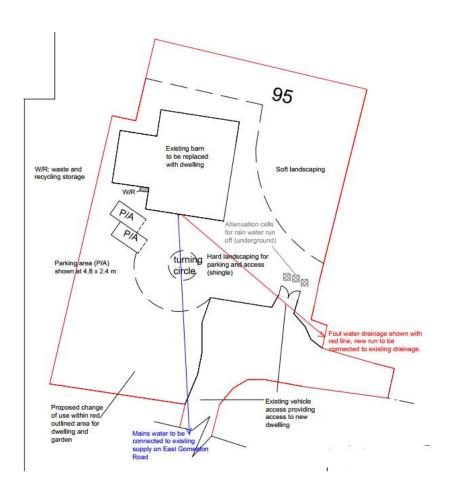
#### **Location Plan**



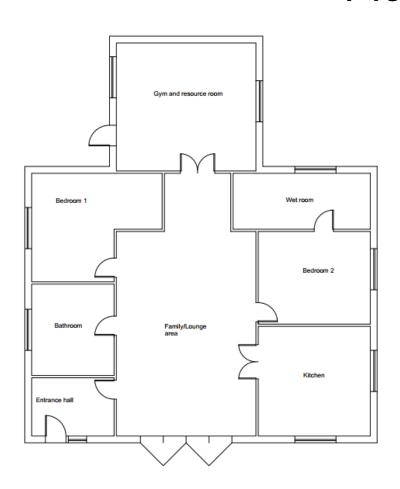
#### **Existing Block Plan**



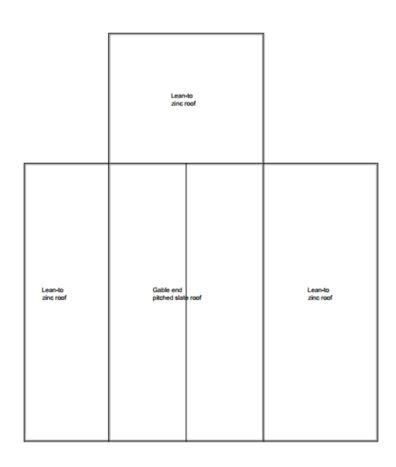
#### Proposed Block Plan



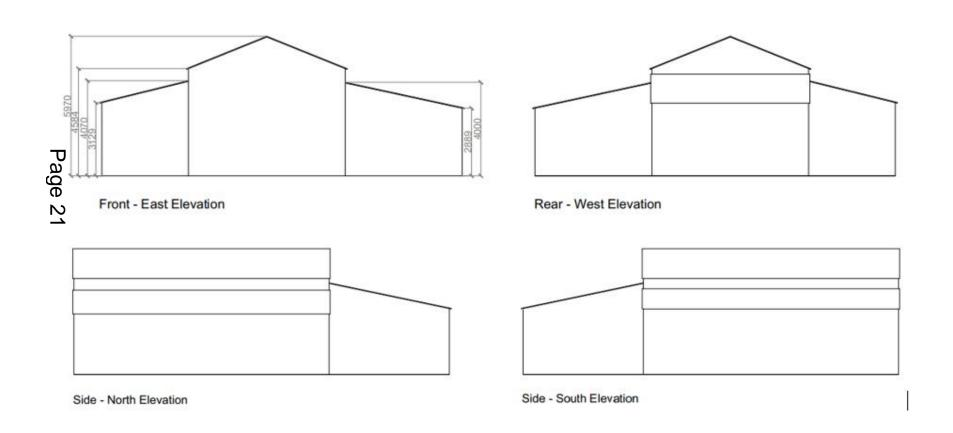
### Proposed Ground Floor Plan and Roof Plan



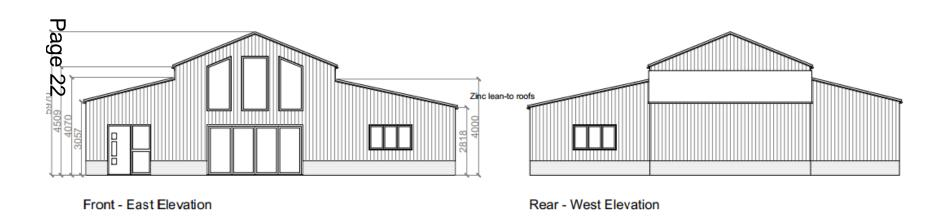
Page 20



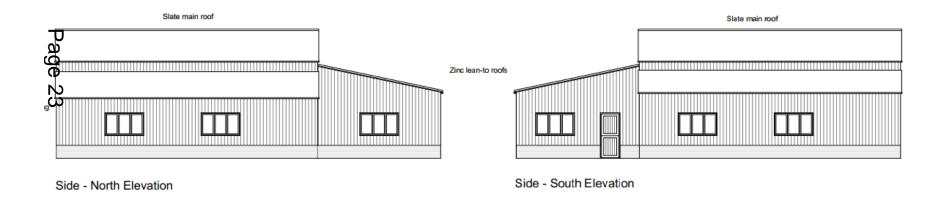
#### **Existing Barn Elevations**



#### Proposed East & West Elevations



#### Proposed South & North Elevation



### Looking north up the drive from East Gomeldon Road



### Looking north from near top of drive



#### **Existing Barn**



#### **Existing Barn**



# Inside existing barn with owl nesting box in centre



### Looking east at top of drive towards existing stables and outbuildings



# Looking towards SW corner from top of drive





# Looking west towards parking area and site of dwelling



### Looking west, existing barn/site of proposed dwelling and neighbouring stables behind





#### Looking north




#### Looking south



### Looking south west with Broadfields/housing in background on south side of East Gomeldon Road



#### Looking east



#### Looking SE at existing dwelling







### Southern Area Planning Committee

8th December 2021